



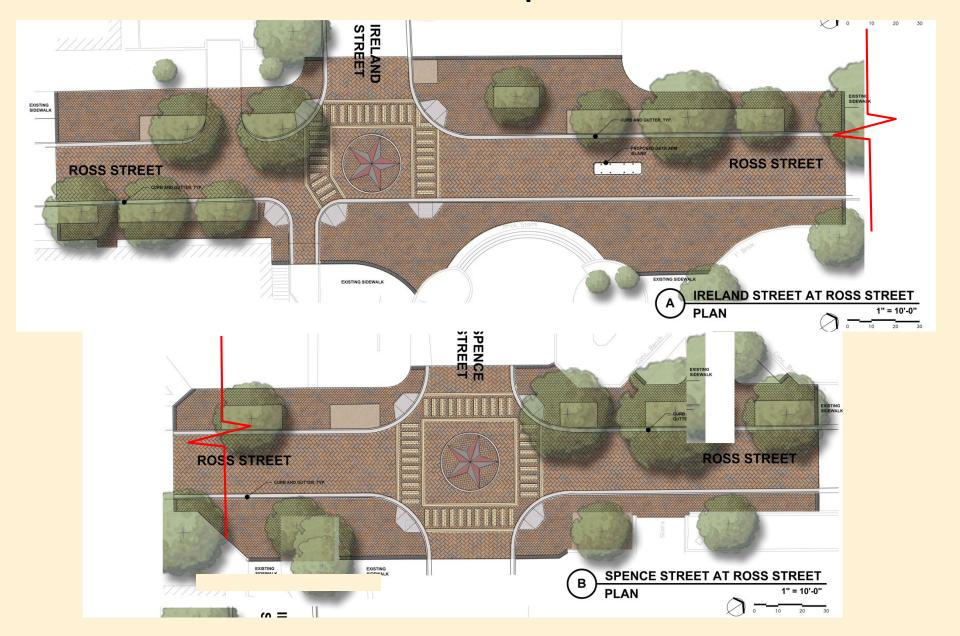
Ross Street Update

including the Northgate Pedestrian Project & Wellborn Grade Changes

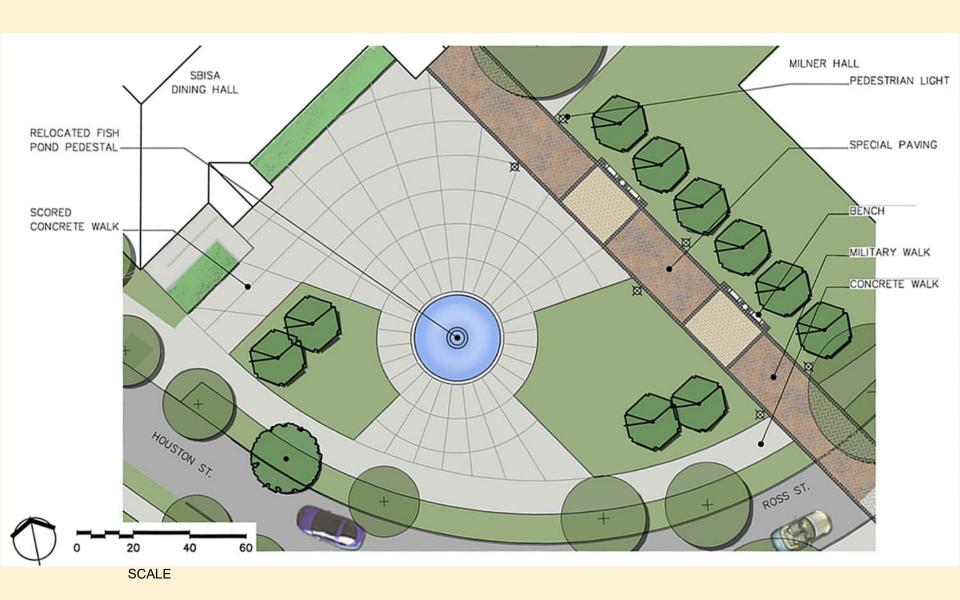
Faculty Senate	Feb 14
	LED 14
TS Advisory Council	Feb 15
University Staff Council	Feb 15
Graduate Student Council	Feb 15
Employee Advisory Council	Feb 22
Student Senate	Feb 23
Open Forum	March 2
Open Forum	March 4
VP for Student Affairs	April 12
Council of Senior Business Administrators	April 20
Chief of Staff and Vice President of Administration	April 28
Division of Administration Student Advisory Board	May 3
Council of Senior Business Administrators Spring Workshop	May 19

2011

Ross Street Paver Plan – Facilities Planning & Construction Nov 2010 – Sep 2011



New Fish Pond Plaza - Facilities Planning and Construction



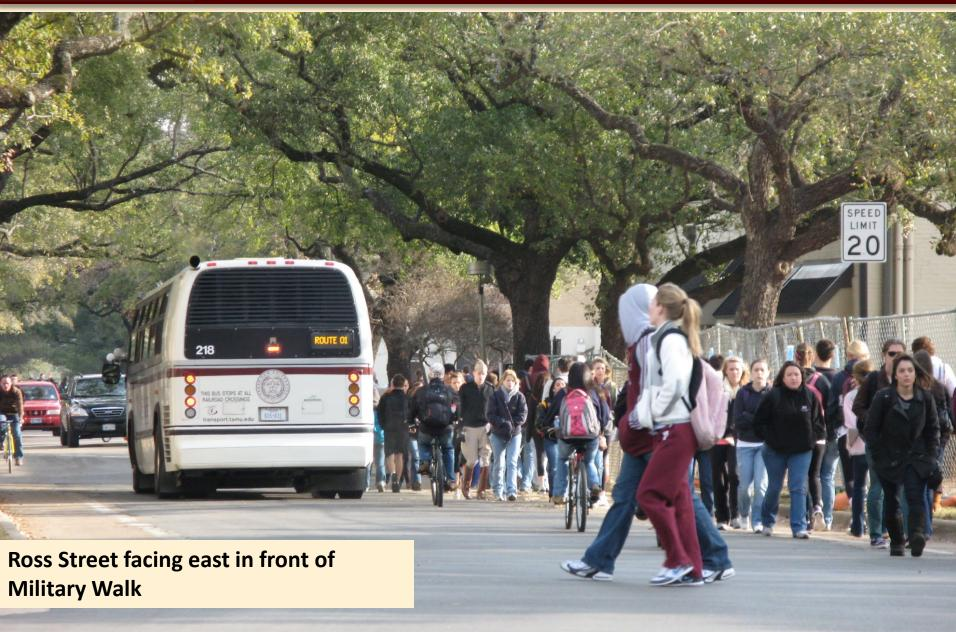


Vision 2020

- Imperative 8: Enrich Our Campus
 - Maintain and Enhance the Campus Environment
 - "Movement of students, faculty, and staff around the campus should be convenient."
- "Maintain the pedestrian-friendly character of the campus as it grows."
- "special places that reinforce that narrative.
 Military Walk from Rudder Center to Sbisa Hall..."



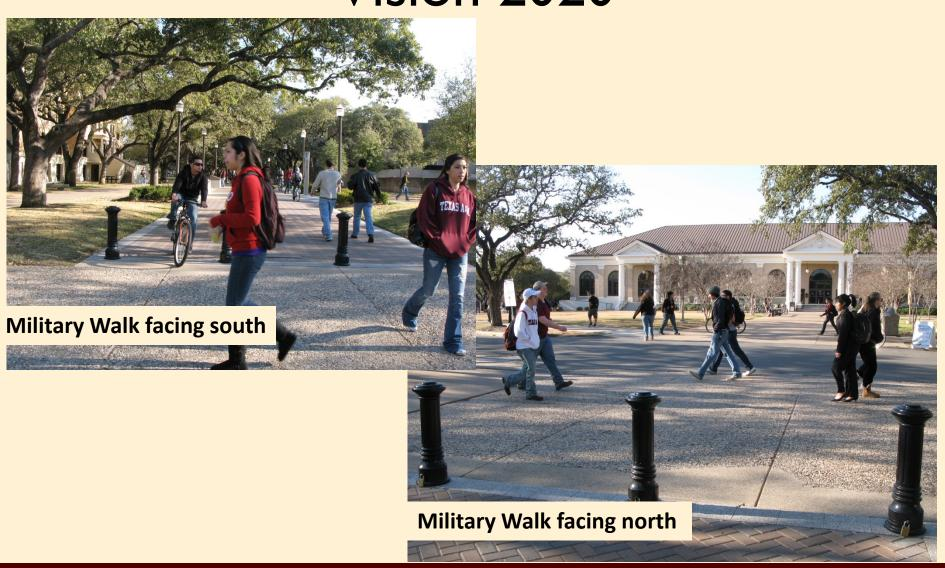








Vision 2020













- Two prerequisites to any successful access system were identified by the task force as essential for safety, convenience and effectiveness of movement. They are as follows:
 - Remove the impediment created by the railroad on campus.
 - Manage the conflicts caused by the interaction of pedestrians and bicycles with vehicles.





- Modify on-campus street system.
 - Designated bus corridors
 - Ross Street repaired and reopened to transit
 vehicles only during the day, all vehicles at night
 - Fish Pond area available to transit vehicles
- ...Minimize pedestrian/vehicular conflicts...
- The safety of pedestrians should be ensured.
 Pedestrian safety is affected by how well the travel modes are integrated.






- The pedestrian nature of campus is important. The system should be easy and friendly.
- Our pedestrian-oriented campus is, in other words, a priceless asset.





- ... a campus that combines several modes of transportation in an orderly manner to meet a variety of needs....predominantly pedestrian travel on campus, using comfortable, attractive and efficient pathways....
- manage the congestion caused by the interaction of pedestrians and bicycles with vehicles on and around campus



















Campus Master Plan 2004


- "...keep private cars to the periphery, and make the campus an accessible, pedestrian one."
- "There is a sustainable, compact core that supports efficient and enjoyable pedestrian travel."
- "Excessive vehicular access to many parts of the campus conflicts with use by pedestrians."
- Limited access streets should be open to vehicular use from 6:00 pm to 6:00 am...



Campus Master Plan 2004

- "The Master Plan recommends limiting the access of private vehicles to certain paths within normal business hours."
- "In addition to creating a need to provide parking for an astonishing number of cars, the introduction of so many cars on campus causes conflicts with other modes of transportation...In general, private vehicles are not allowed access to the historic core of the campus during business hours."








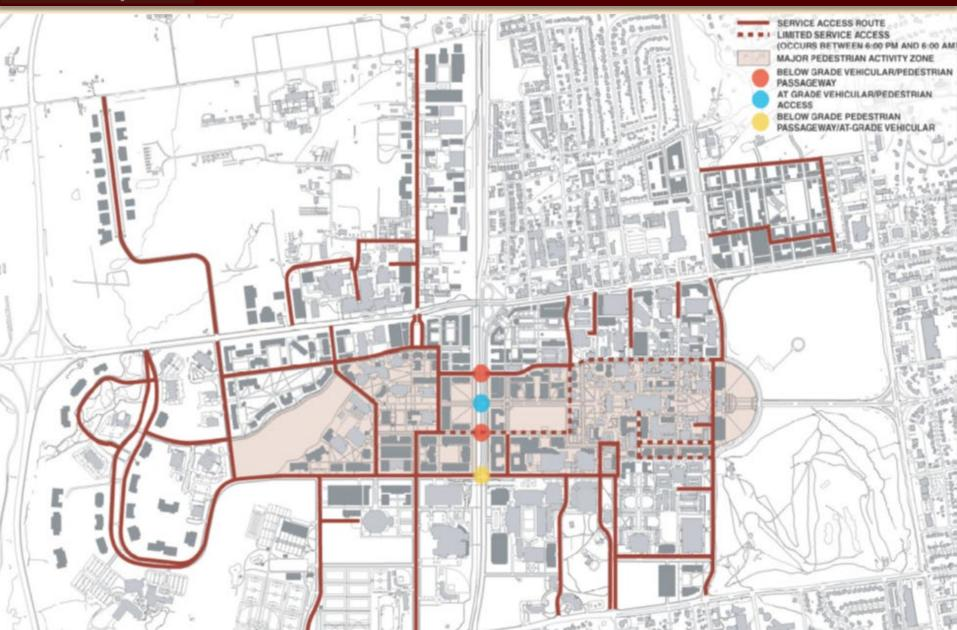








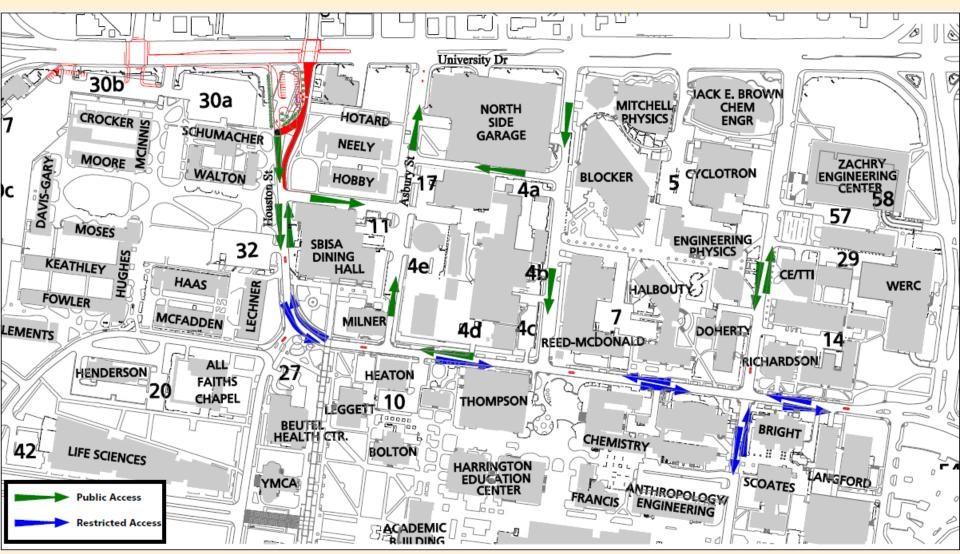








Ross Street Traffic Flow







Ross Street Project Timeline

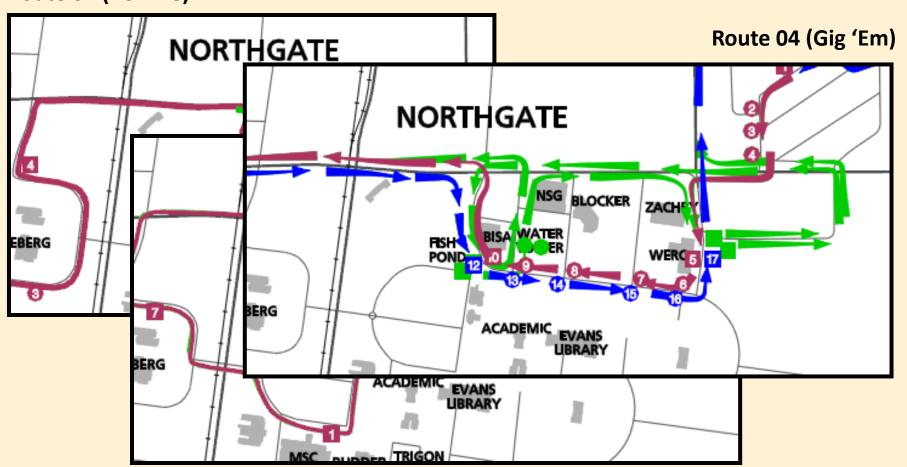
- FP&C Project
- \$4 million
- Ross Street Project begins Dec 2010
- Spence St open Feb 2011
- Ross Street Project complete Sep 2011



Ross Street Transit Impact

Green is current route

Route 01 (Bonfire)

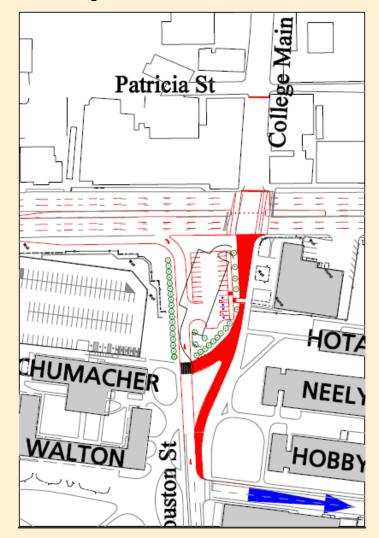


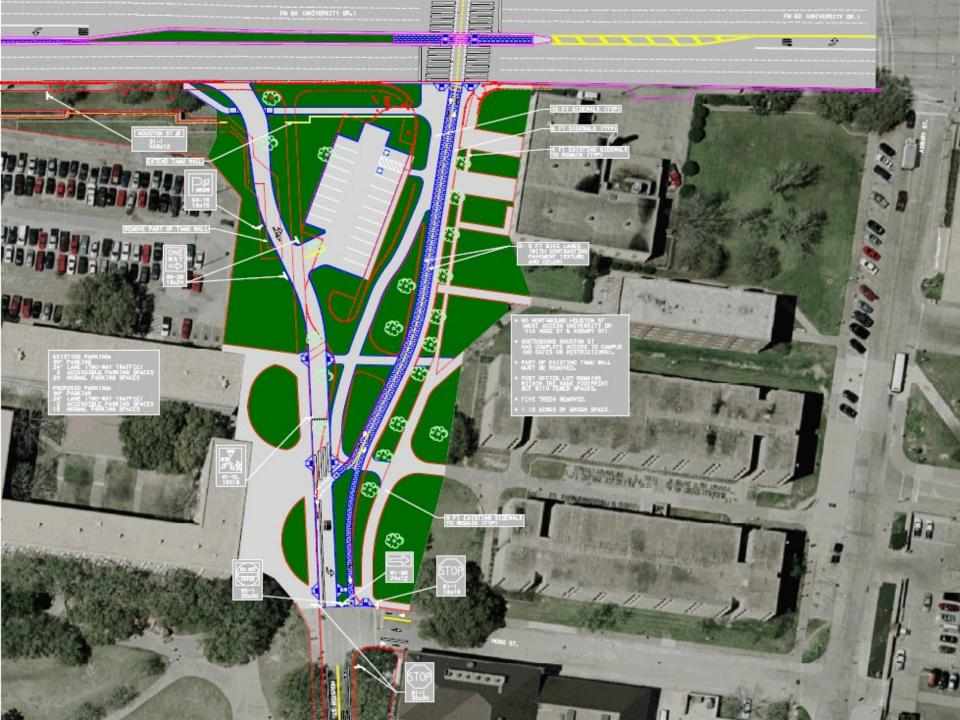




Northgate Pedestrian Improvement

- TxDOT project
- TxDOT funded
- January 2012 Sept 2012



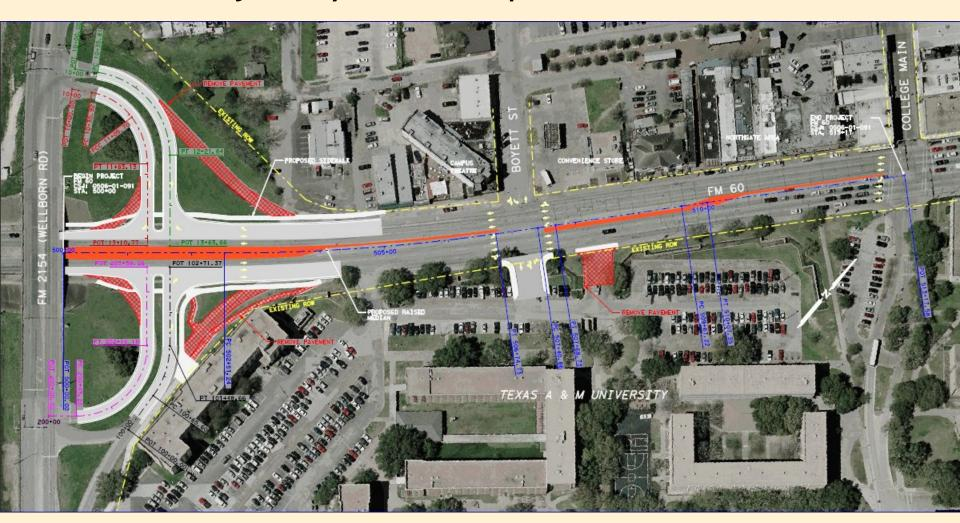


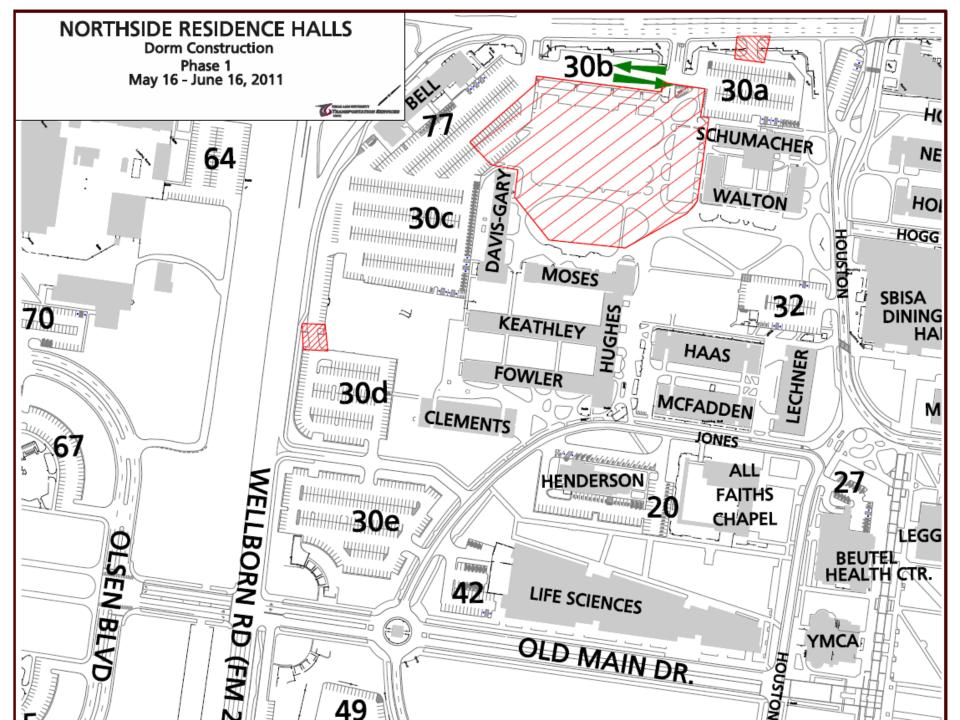


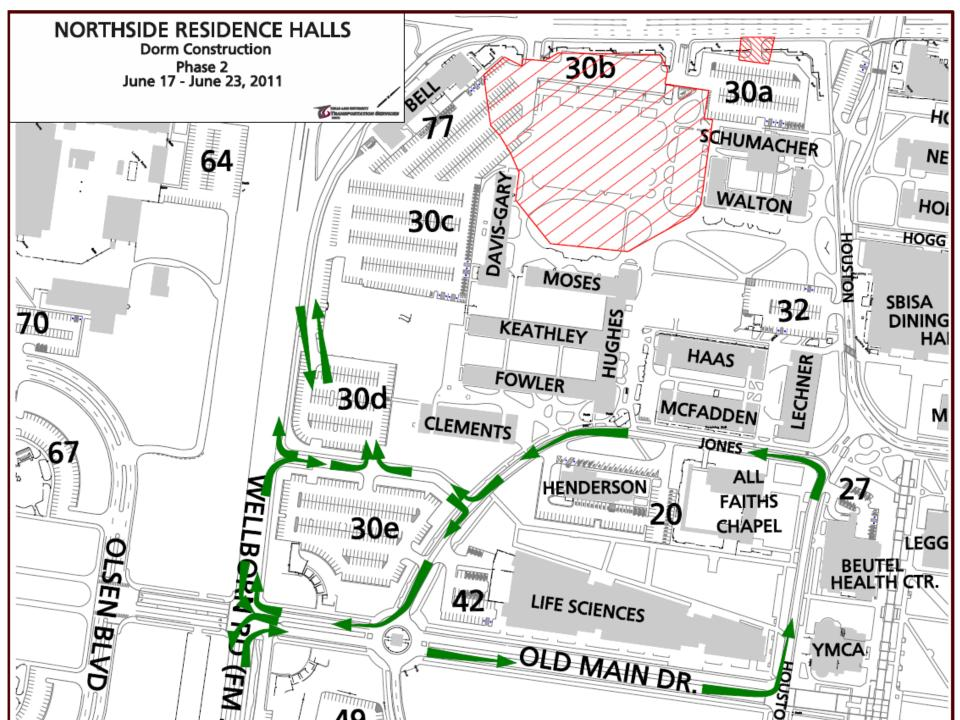


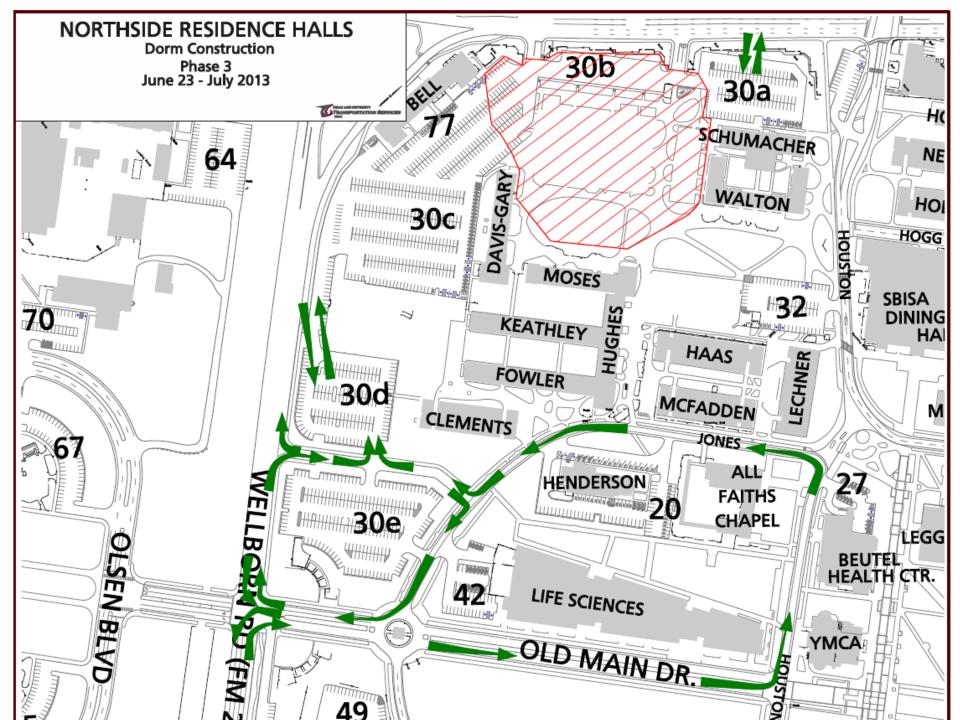
Northgate Pedestrian Improvement

January 2012 - September 2012













Wellborn Road Grade Separation

June 2011 – January 2013







Wellborn Road Grade Separation





Wellborn Road Grade Separation

- FP&C project
- \$34 million
- Wellborn and Old Main will remain open but there will be lane closures
- June 2011 January 2013





THE DRAWING IS CONCEPTUAL IN NATIFIE WIS IS SUBJECT TO CHANGE. NO SERVICIPES ON REPRESENTATIONS, EXPRESSION BEY, AD CONCEPTUALS. THE ACTUAL CREEKS, LOCATION ON CHARACTER OF THEIR MANAGE RESIDENCE THE STAR IS NOT FOR PRINCE ON CONCENTRATION IN ARMOUSE.

CONCEPTUAL BRAWING MAY 03, 2010 CICA PROJECT NO. 108-103

TAMU WELLBORN ROAD

Tree Removal Exhibit Landscape Improvements

Texas A & M University

College Station, Texas

LEGEND:







EXISTING TREE TO



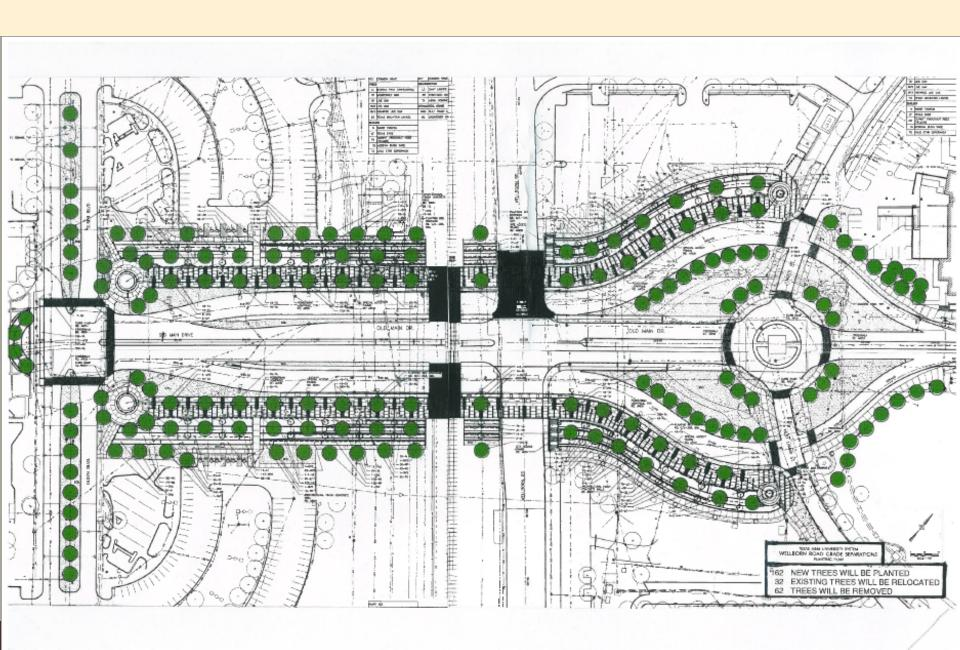
BE REMOVED



CLARK CONDON A S S O C I A T E S LANDSCAPE ARCHITECTURE

rogan Stella Link Road. Houston, Texas: 77035 193,719,871,819, 199,719,871,9886 www.clonicondon.com

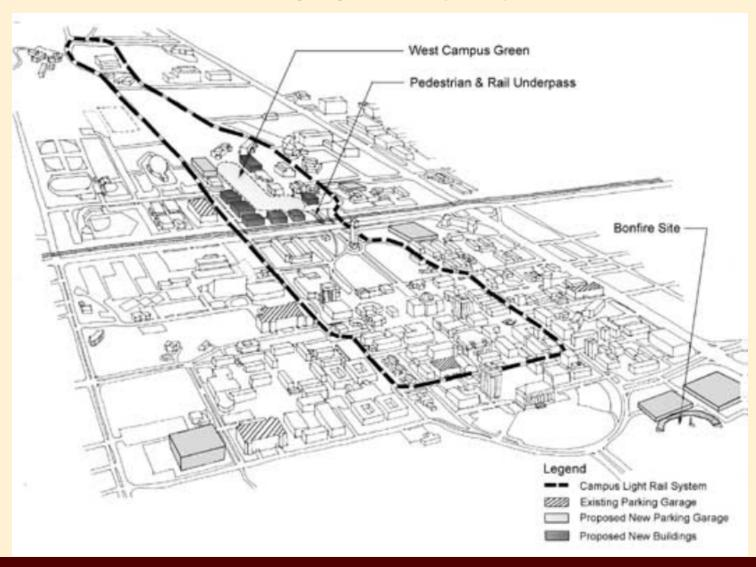








Vision 2020







http://transport.tamu.edu/parking/forums.aspx

Peter W. Lange Executive Director plange@tamu.edu