


## Dismount Zone Expansion









## Background

- What are Dismount Zones?
  - **Defined areas** where users dismount bicycles and boards to walk through the area
  - Adopted as a campus culture and self policed
- Why have Dismount Zones?
  - A high volume of pedestrians in conjunction with bicycles and skateboards creates a hazardous environment







### **Proposal**

- How can dismount Zones improve?
  - An Extension of dismount zones would allow for pedestrians to co-exist with cyclists
  - Alternative routes dedicated for SMVs, bikes, and skateboards are a necessity
- When should Dismount zones be extended?
  - New dismount zones should be gradually introduced over time so the campus community has the opportunity to adapt







#### **Master Plan**

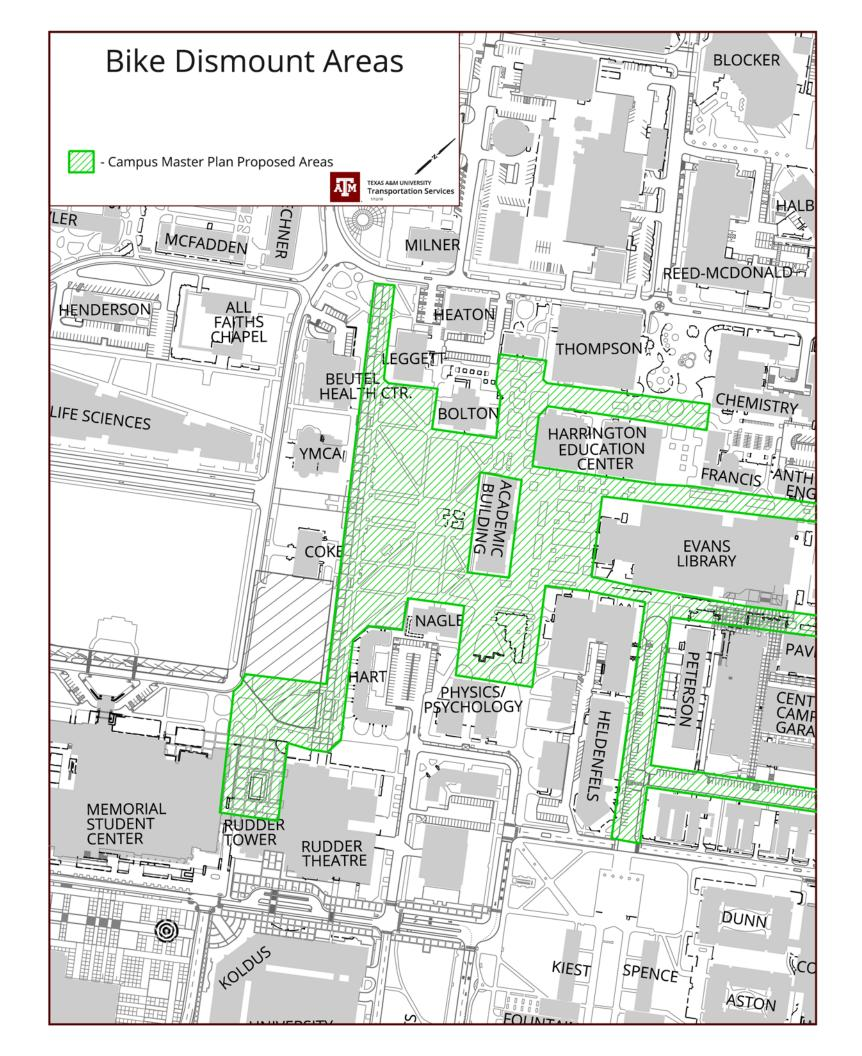


#### **Location of Interest**



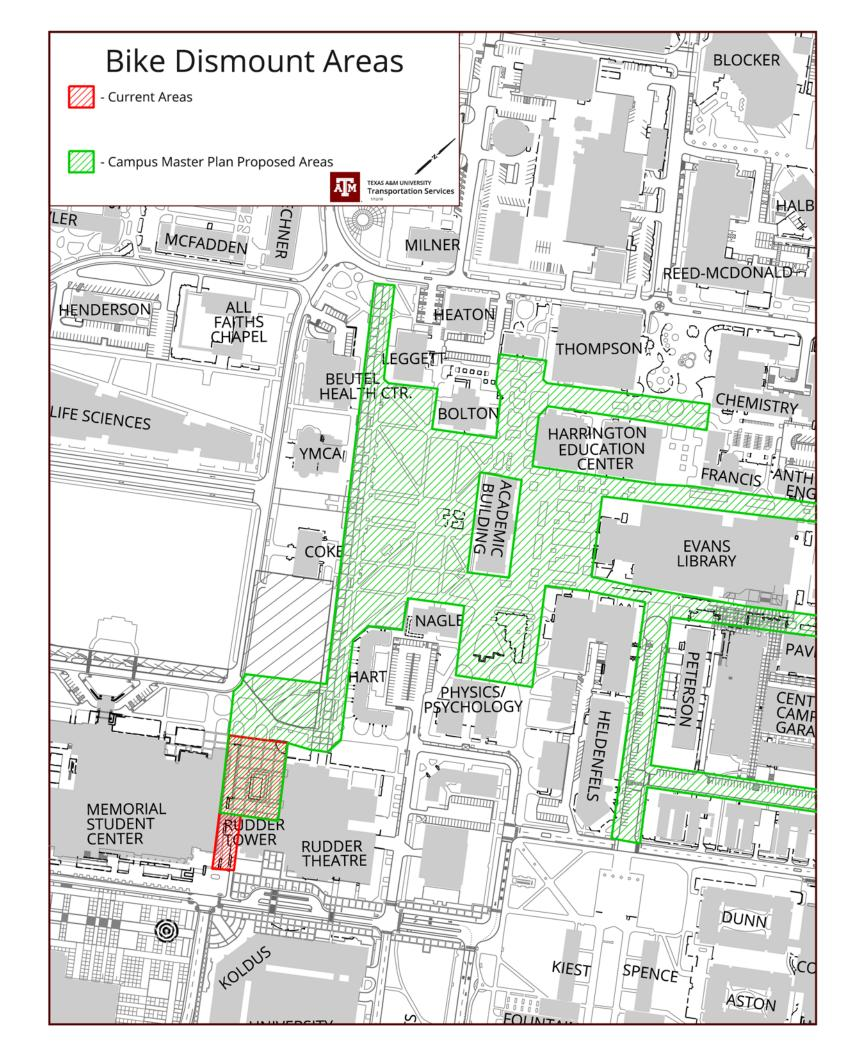
#### **Master Plan**

The Master Plan proposes future implementation of dismount zones in high traffic areas



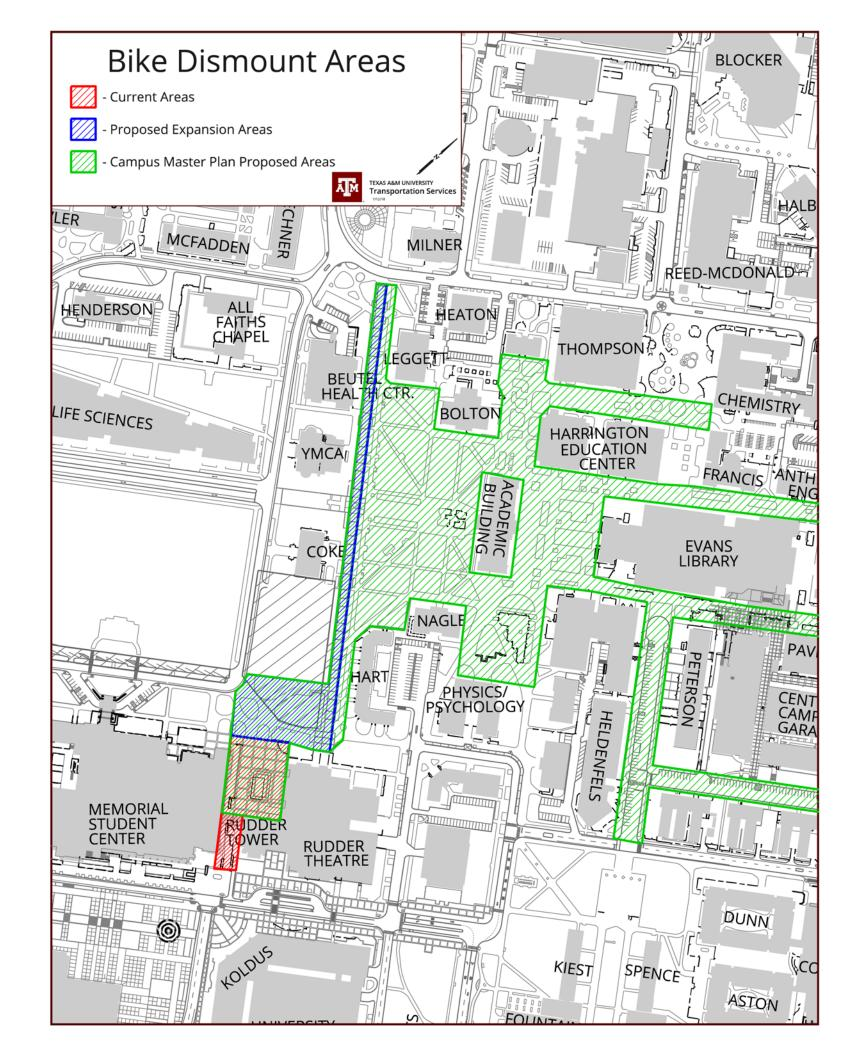
#### Current

The **Dismount Zone** is **currently implemented** at Rudder Plaza to **increase safety** for the pedestrian user



## **Proposal**

Military Walk would transform into a pedestrian walk only zone as Bicycles, skateboards, and SMVs would be redirected to an adjacent sidewalk (running parallel).




## **Proposal**

Implementation of a new zone is **timely** as the **construction barricades** at the new Student Services Building **creates** additional **congestion** 

**Should** the **dismount zone** be for **all SMVs or just bicycles and skateboards?** 











# TEXAS A&M UNIVERSITY®

## Thanks & Gig'em!

campusplan.tamu.edu

